England 1895
Excerpt from a Rand McNally Atlas map of Europe (12)

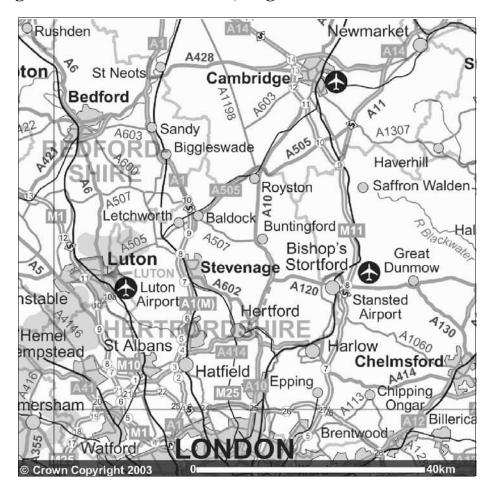


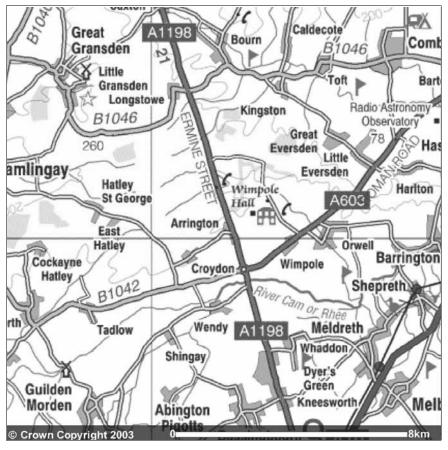
Arrington Area North of London, England

The map at right shows the area just north of London, England.

Look to the top of the map, west of Cambridge.

The intersection of roads A1198 and A603 is near the town of Arrington, in Cambridgeshire County.



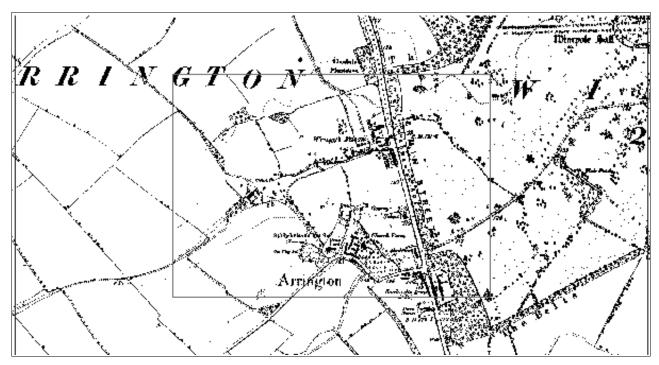


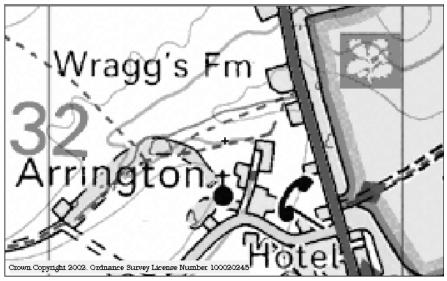
The map at left is a close up of the area, showing the town of Arrington more closely.

The maps used on this page are courtesy of Get-A-Map (19).

Image produced from the Ordnance Survey Get-a-map service. Image reproduced with kind permission of Ordnance Survey and Ordnance Survey of Northern Ireland.

Arrington, England - Then & Now







The black and white map above is a copy of a mid 1800s map of Arrington, England.

To the left are copies of present day Arrington England. First a road map, then an aerial photograph of the same section.

All maps on this page are courtesy of old-maps.co.uk

Images produced from the www.old-maps.co.uk service with permission of Landmark Information Group Ltd. and Ordnance Survey